MELCOME

Thank you for taking the time to attend the Summerland Rodeo Ground's public open house. These panels are here to provide you with information about the current site and to inspire park improvement ideas for the future.

The District of Summerland staff and members of the design consultant team are here to answer any questions you may have about this project. Please take your time and read through all the information and let us know your vision for the future of the Rodeo Grounds site!

WHY ARE WE HERE?

The 2018 District of Summerland Parks & Recreation Master Plan recommended that the District: "Undertake a master plan for the Rodeo Grounds, exploring community needs and possible uses for the site, servicing requirements and costs and possible operating arrangements".

The overall goals for the project, partly facilitated by the engagement process are:

- Provide a long-term vision for the property
- Provide staff direction on property operations and management
- Provide recommendations for operational requirements and capital investments including costing over the next 15 years.

Like many smaller communities, one of the main challenges for the District of Summerland is balancing demand for park services with available resources. As the Summerland region grows in both population and popularity the shared community spaces must grow and mature, to meet your needs.

Recognizing the Rodeo Grounds as an important part of the District's cultural heritage, and a vital piece of the region's natural land reserve, direct input from Summerland residents will be key to envisioning a successful future Master Plan of the site.

HAVE YOUR SAY!

Nobody understands Summerland and the Rodeo Grounds like you, and we are here to listen. Please take this time to review our panels, meet the team and share your stories. We have several options for you to share information both here and on-line, so please enjoy yourself and lets hear what you have to say!

For more information on this project, please visit: www.summerland.ca/rodeo-grounds-master-plan



PROJECT TIMELINE

2022

		ZUZZ
Project Start Up Site Visit Meeting with Parks and Recreation Advisory Committee	1318	Oct
Key Contributor Workshop Public Open House Online Public Survey Opens	23	Nov
Engagement Review with City Council	12	Dec
Online Public Survey Closes	15	Dec
Preliminary Engagement Report Available Online	06	2023 Jan
(Two) Master Plan Concepts Public Open House & Online Survey	15	Feb
Master Plan Engagement Review with City Council	Mid	Mar
Final Submission of Project Deliverables	Mid	Apr
	Meeting with Parks and Recreation Advisory Committee Key Contributor Workshop Public Open House Online Public Survey Opens Engagement Review with City Council Online Public Survey Closes Preliminary Engagement Report Available Online (Two) Master Plan Concepts Public Open House & Online Survey Master Plan Engagement Review with City Council Final Submission of	Meeting with Parks and Recreation Advisory Committee Key Contributor Workshop Public Open House Engagement Review with City Council Online Public Survey Opens Engagement Report Available Online (Two) Master Plan Concepts Public Open House & Online Survey Master Plan Engagement Review with City Council Master Plan Engagement Review with City Council Mid Final Submission of



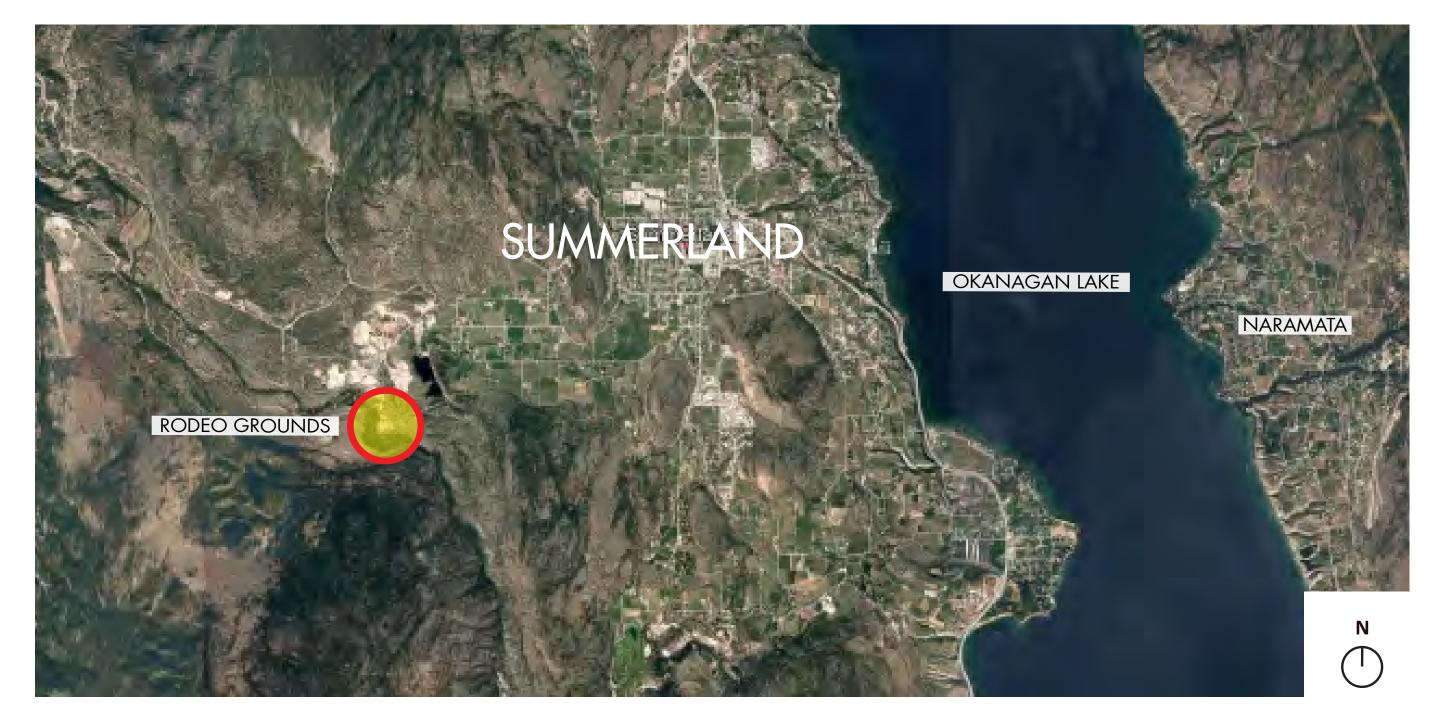


SITE CONTEXT

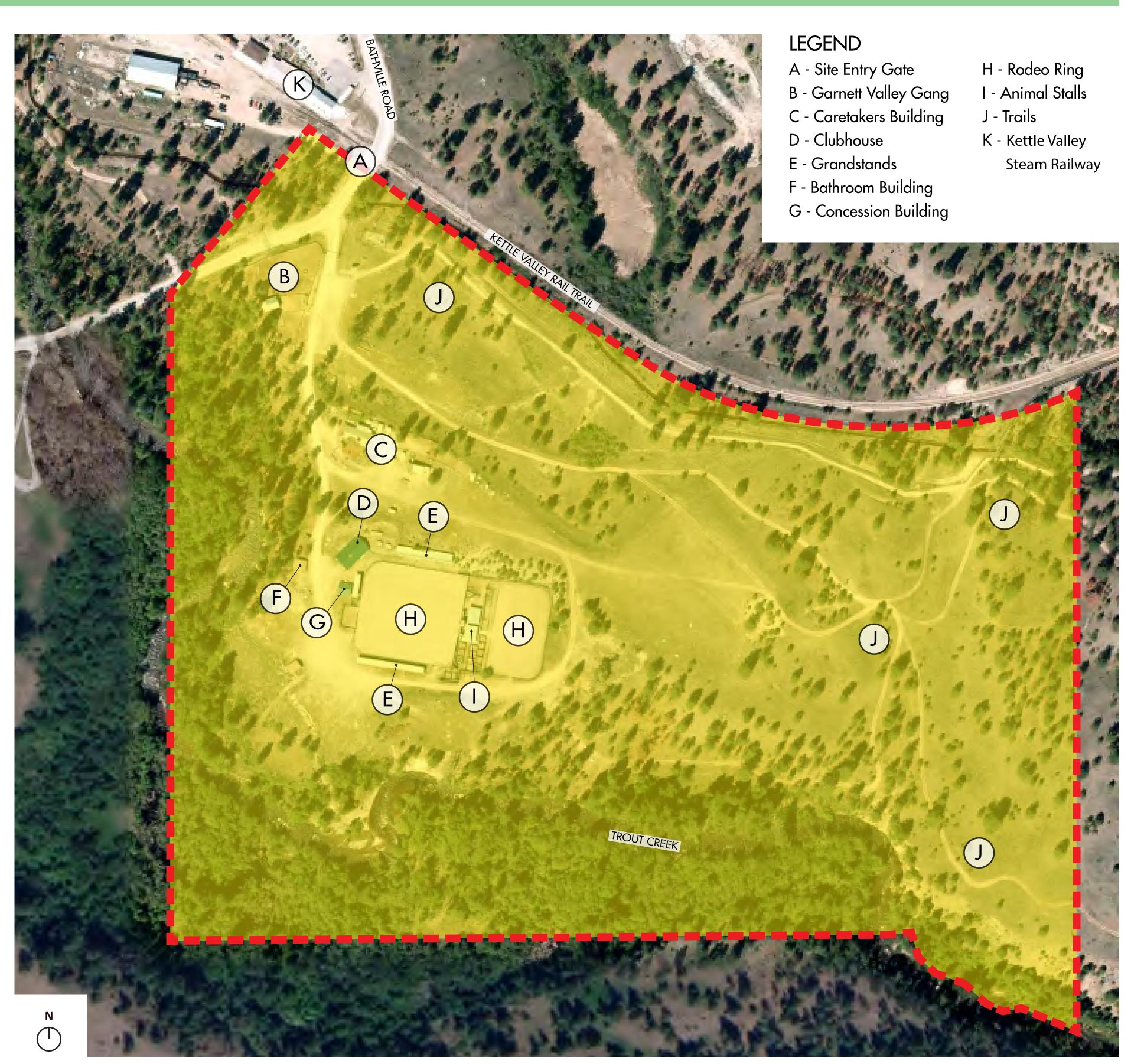
The District of Summerland makes up part of the Southern Interior area of the larger Thompson Okanagan region.

While the town of Summerland sits on the shores of Okanagan Lake and has embraced its lakefront community and spirit, the Rodeo Grounds is situated in an iconic landscape and historical setting within the rolling grassland and hills west of town. A 10 minute drive west from downtown, the grounds are a gateway to outdoor recreation along the Kettle Valley Rail Train and Trout Creek, as well as serving as a main trailhead for both the Trans Canada Trail and Conkle Mountain trail network.

The Summerland Rodeo Grounds spans over 73.76 acres of community parkland. It is has two riding rings, grandstands, animal stalls, a seasonal concession cook shack, seasonal washroom building with showers, a community clubhouse



Site Location




Rodeo Grounds Existing Boundary


EXISTING SITE
















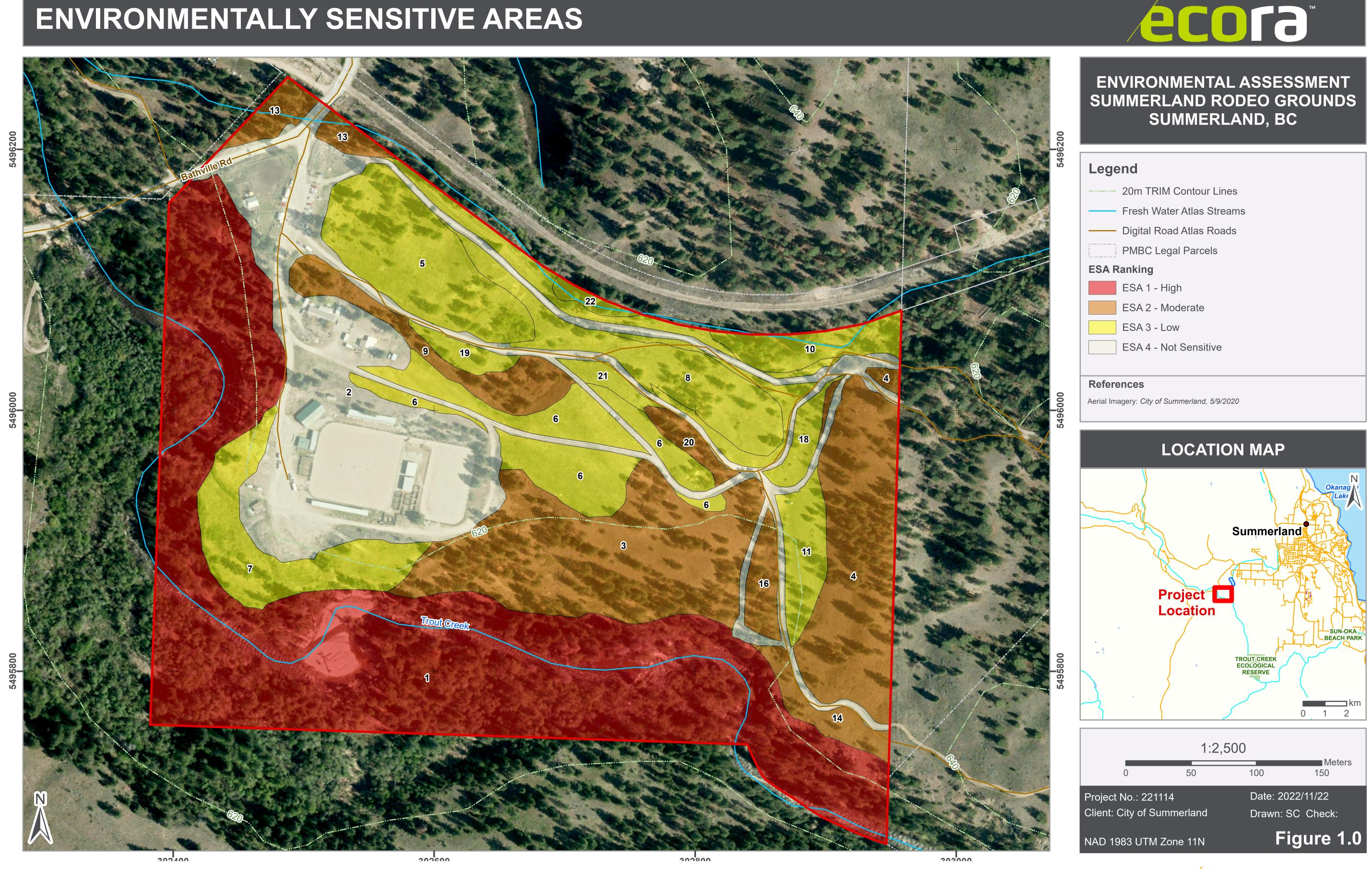




















Place a dot...

Let us know what you would like to see in the new Master Plan. Place a dot on all the activities and amenities that you think we should incorperate!






























































Place a dot...

Let us know what you would like to see in the new Master Plan. Place a dot on all the activities and amenities that you think we should incorperate!







































THANKYOU

We want to thank you for taking the time today to share your stories and ideas on what the Summerland Rodeo Grounds is and what it can become. Your input is invaluable in this process and we are looking forward to taking this knowledge to the next phase of design development. If you haven't already, please fill out the survey here, on-line or with your smartphone.

Please follow along in the process and check for updates on the District of Summerlands website and at www.summerland.ca/rodeo-grounds-master-plan.

If you have any questions, comments or concerns, please feel fee to reach out as well to: Lori Mullin Director of Community Services



Community Survey QR-Code:



Imullin@summerland.ca or 250-404-0447.



ADDITIONAL COMMENTS

Please use the 'sticky-notes' provided to wrtie any additional comments, questions or concerns, and place in the box below:

